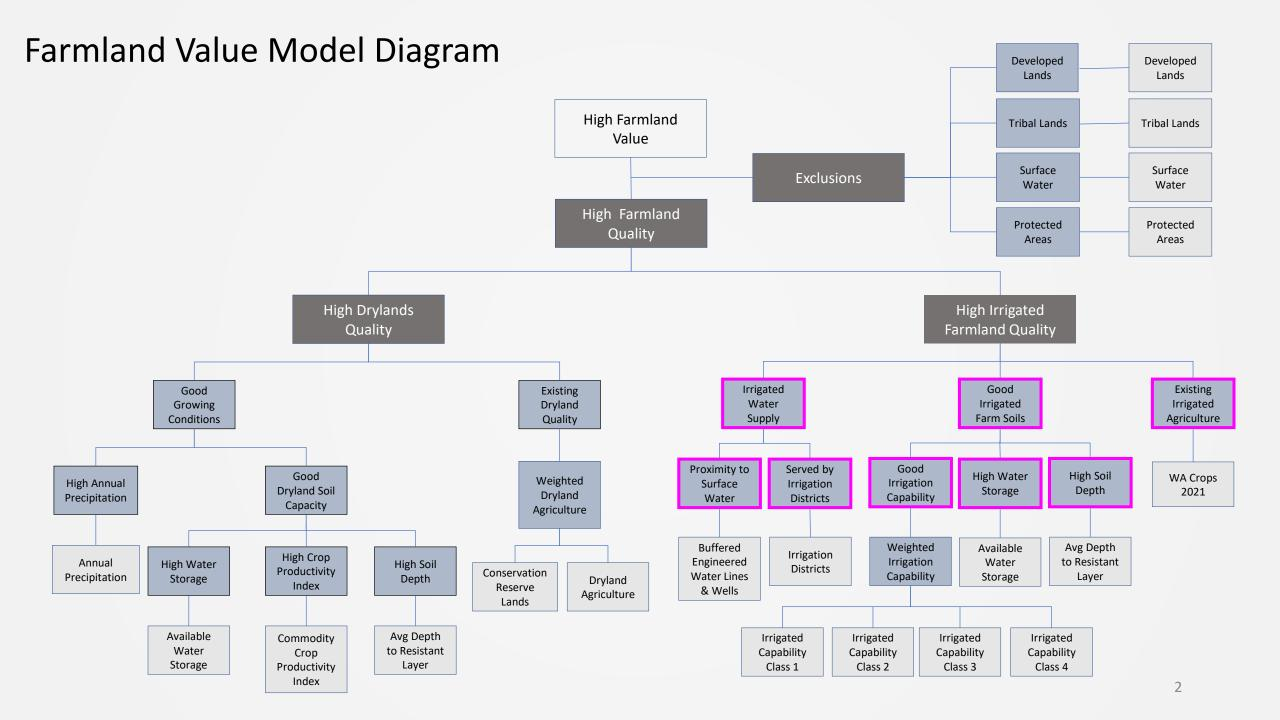
## Farming Mapping Group Update

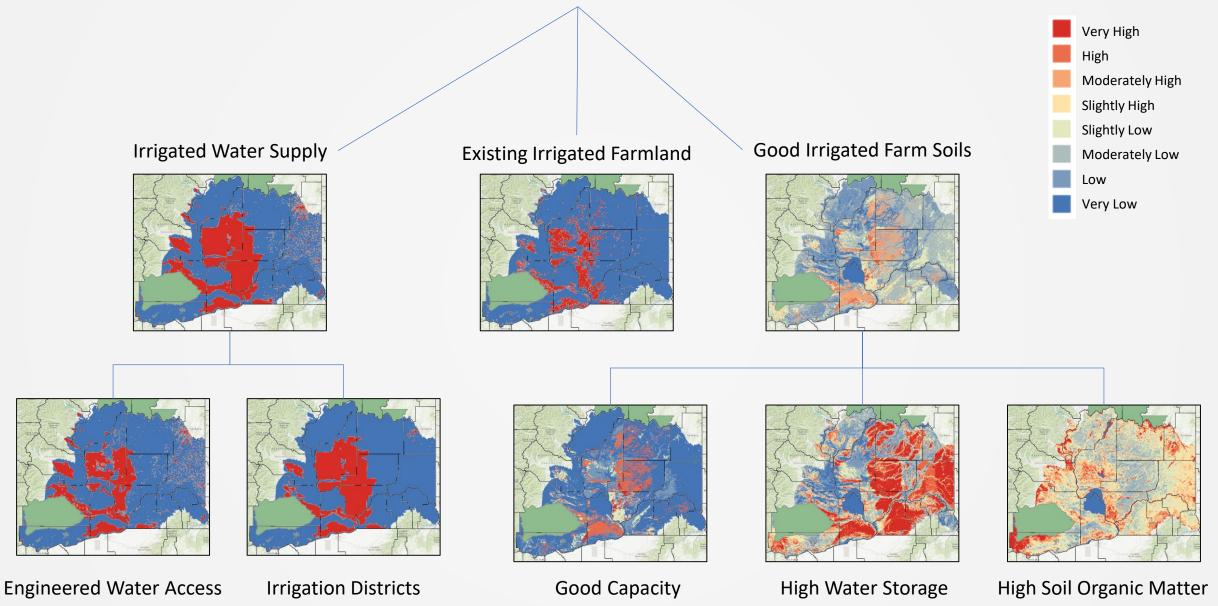
Presented by Jay Kehne, Sagelands Heritage Program Lead, Conservation Northwest

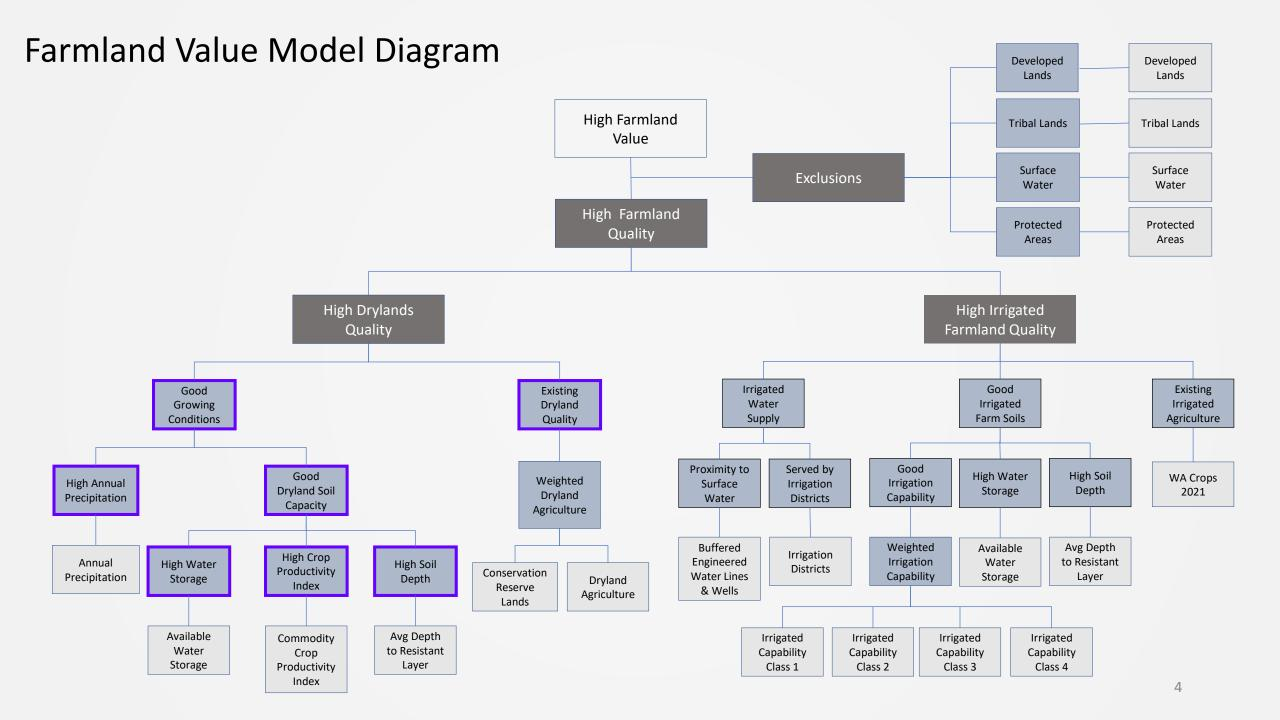
# <u>Goal</u>: Produce a map that illustrates the <u>relative value</u> of irrigated and dryland farming lands based on available spatial data.



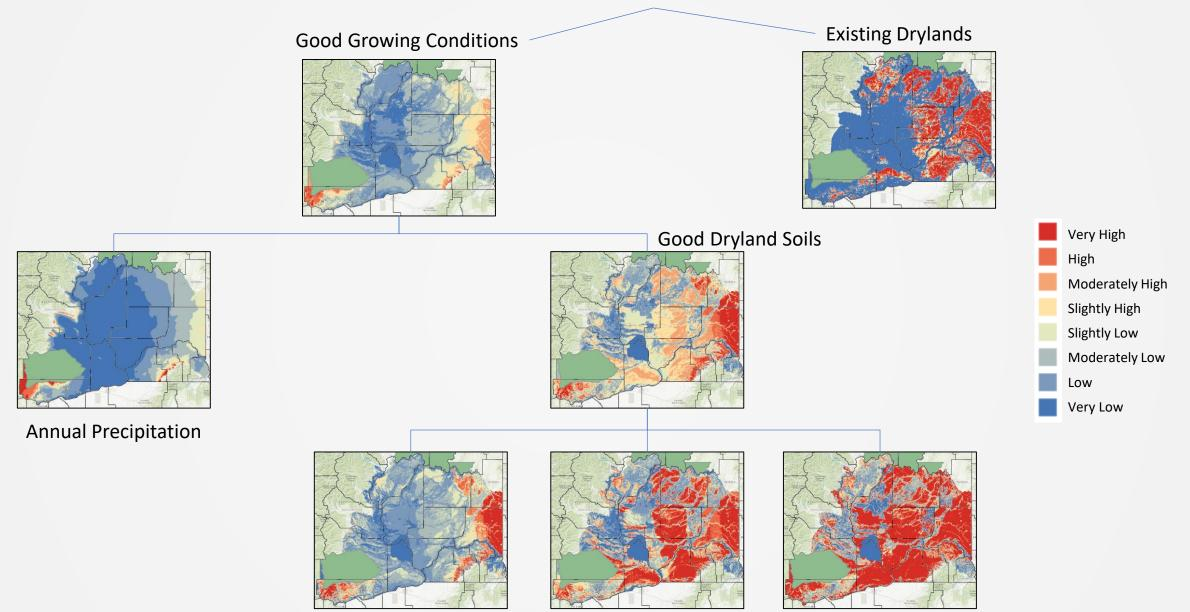


#### High Irrigated Farmland Quality





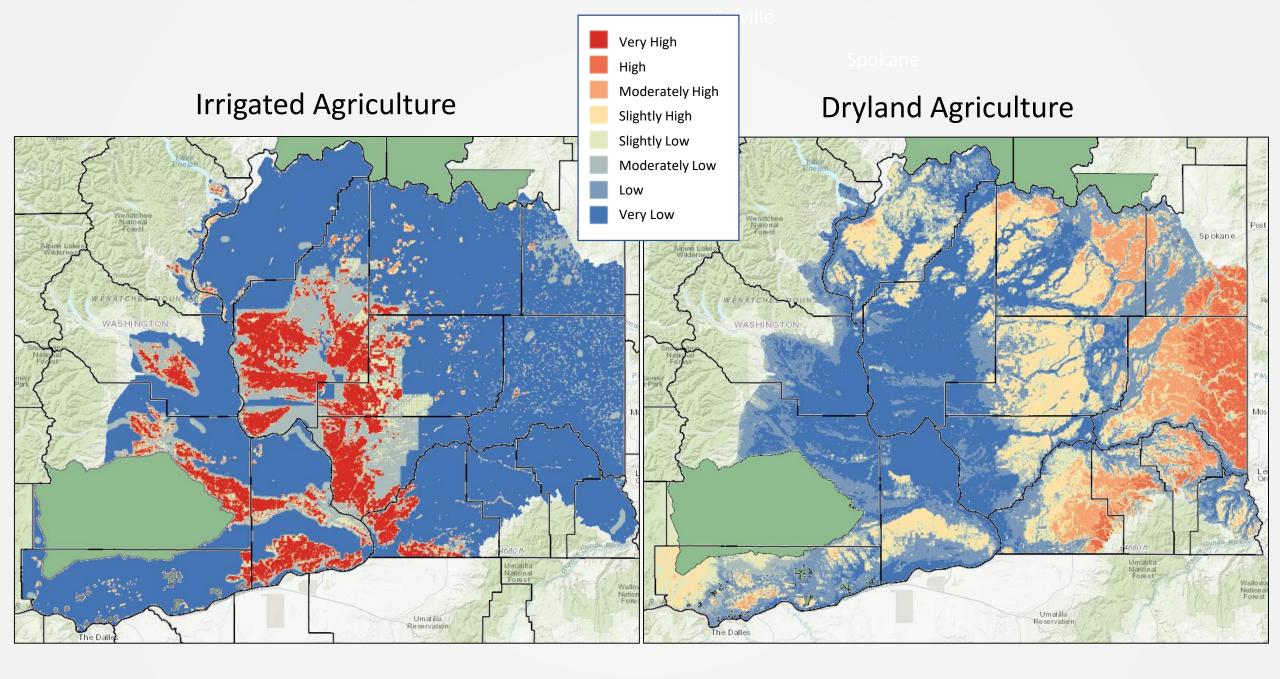
#### **High Drylands Quality**



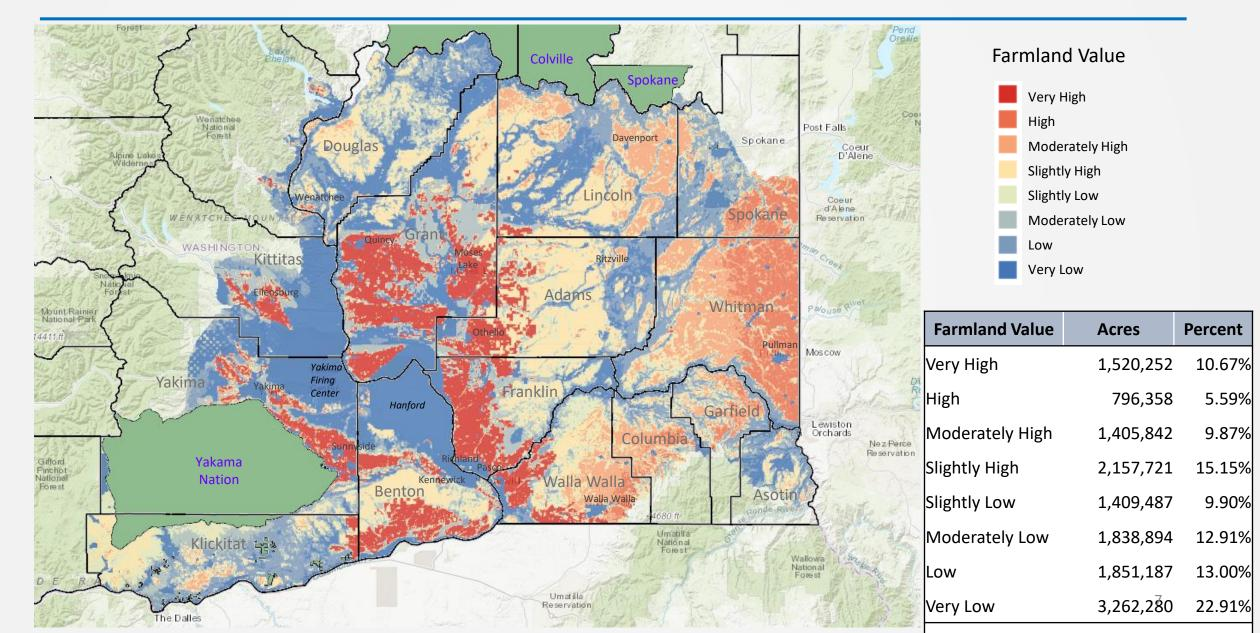
High Crop Productivity

High Water Storage

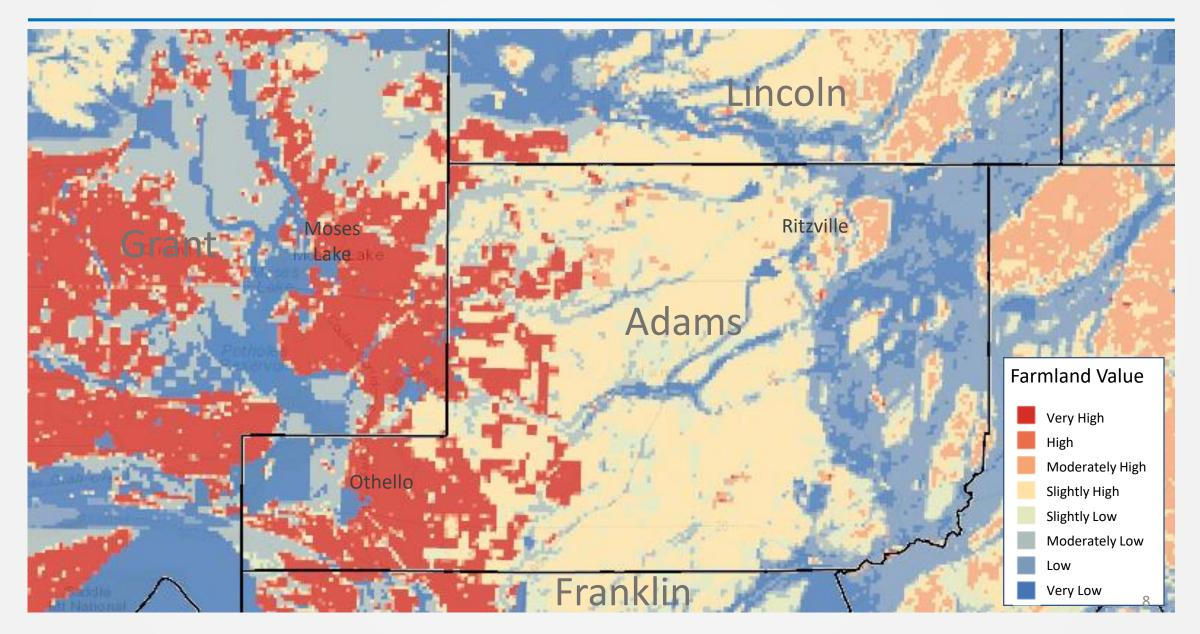
High Soil Depth

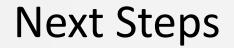


## Farmland Value Review Draft



## Farmland Value Review Draft





- Share with colleagues and others for review and comment
- Update Washington Department of Agriculture CROP dataset
- Make final model refinements

